



Bloor Homes Ltd

Land at South Farm, Wickwar, South

Plan EDP 2: HER records

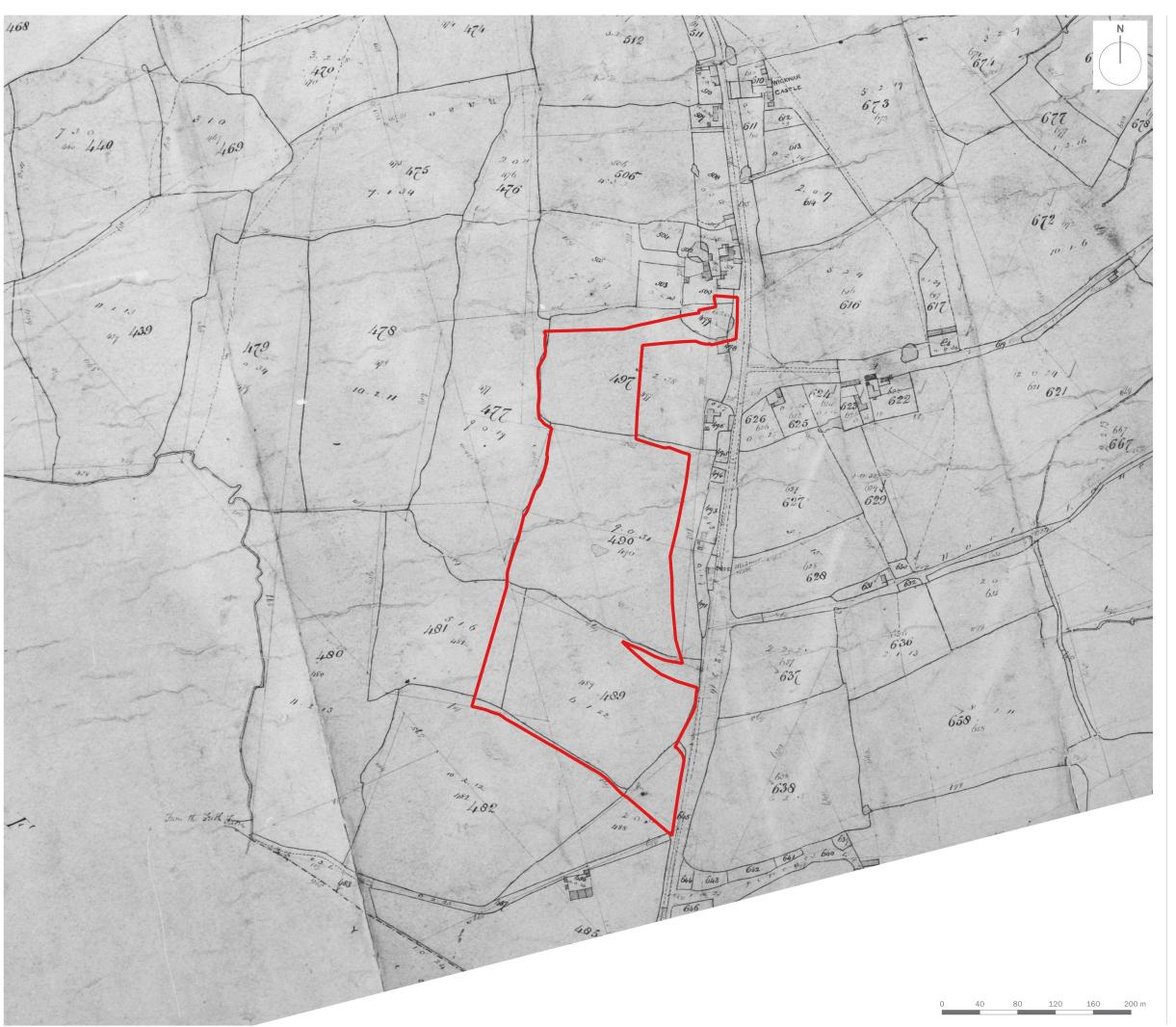
date	16 SEPTEMBER 2021	drawn by	MH
drawing number	edp6190_d009b	checked	RS
scale	1:12,000 @ A3	QA	RB

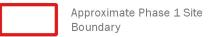


the environmental dimension partnership Land at South Farm, Wickwar, South Gloucestershire Heritage impact Assessment edp6190_r005a



Plan EDP 3 Extract from 1838 Tithe Map of Wickwar Parish (edp6190_d010b 01 December 2021 MH/RS)





client

Bloor Homes Ltd

project title

Land at South Farm, Wickwar, South Gloucestershire

drawing title

Plan EDP 3: Extract from 1838 Tithe Map of Wickwar Parish

date01 DECEMBER 2021drawn byMHdrawing numberedp6190_d010bcheckedRSscale1:4,000 @ A3QARB

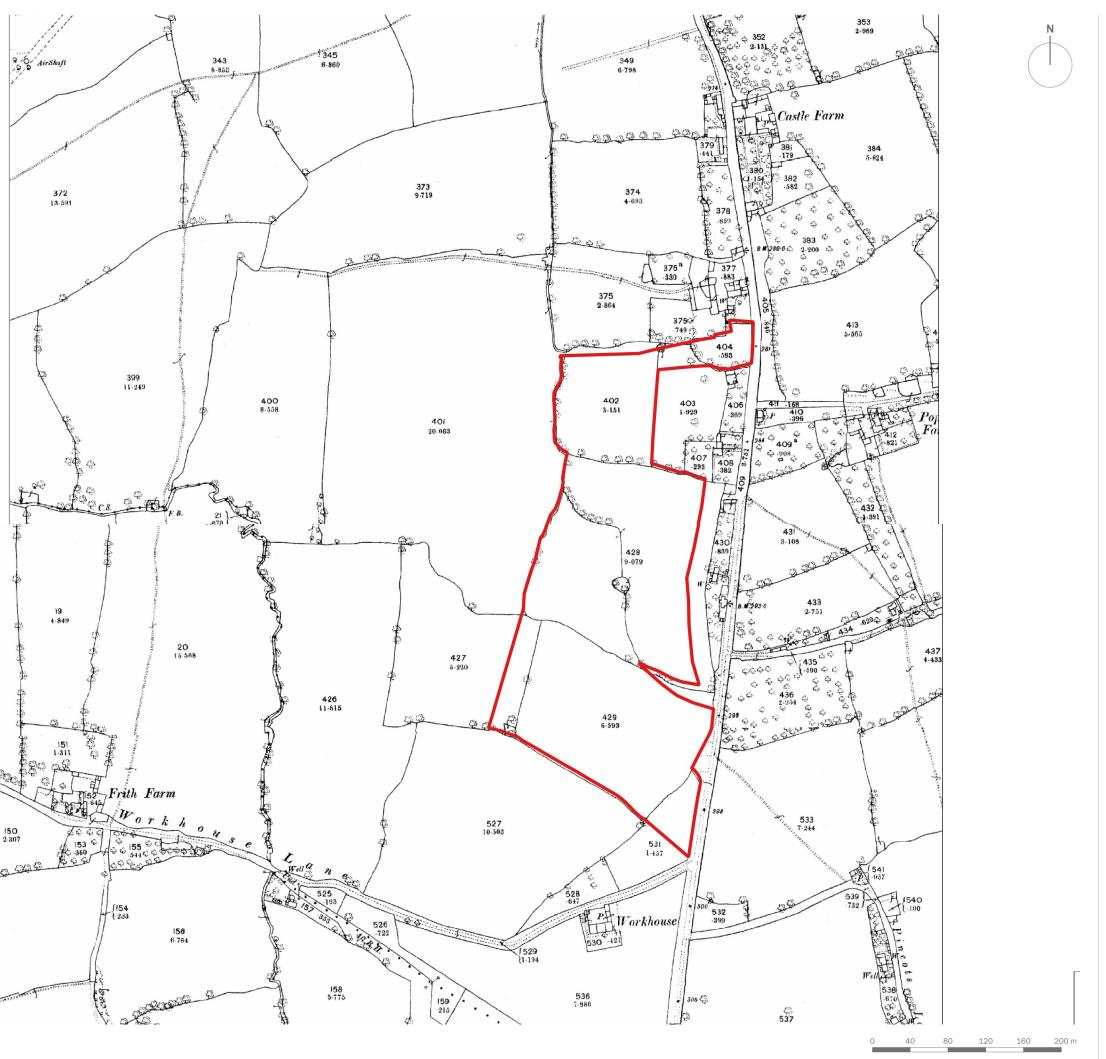


the environmental dimension partnership

Land at South Farm, Wickwar, South Gloucestershire Heritage impact Assessment edp6190_r005a



Plan EDP 4
Extract from 1882 First Edition Ordnance Survey Map
(edp6190_d011b 01 December 2021 MH/RS)





client

Bloor Homes Ltd

project title

Land at South Farm, Wickwar, South Gloucestershire

drawing title

Plan EDP 4: Extract from 1882 First Edition Ordnance Survey Map

date01DECEMBER 2021drawn byMHdrawing numberedp6190_d011bcheckedRSscale1:4,000 @ A3QARB



the environmental dimension partnership



CARDIFF 02921 671900

CHELTENHAM 01242 903110

CIRENCESTER 01285 740427

info@edp-uk.co.uk www.edp-uk.co.uk

The Environmental Dimension Partnership Ltd. Registered as a Limited Company in England and Wales. Company No. 09102431. Registered Office: Tithe Barn, Barnsley Park Estate, Barnsley, Cirencester, Gloucestershire GL7 5EG



URBANGARE DESIGNES BROUPS BY STILL BY S

IEMA Transforming the world to sustainability

Landscape Institute Registered practice